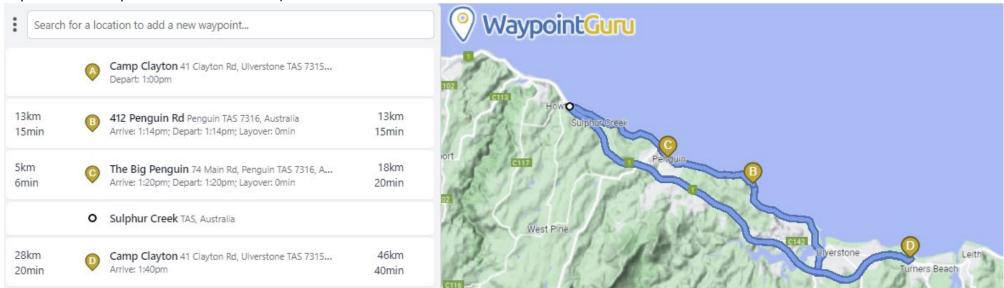


National Run - Sunday Ride Plan to Burnie/Table Cape/Sisters Beach. Departing 1pm Sun 20th Oct 2024. Ride Leader – Duane Witt 0484 342 676

Option 1 (45 mins)

Depart Camp Clayton 1.00pm for Sulphur Creek Roundabout via Ulverstone and Penguin. Return via Bass Highway. (Remaining riders will continue to Table Cape from the Sulphur Creek Roundabout.)



Maps / Duration / Distance

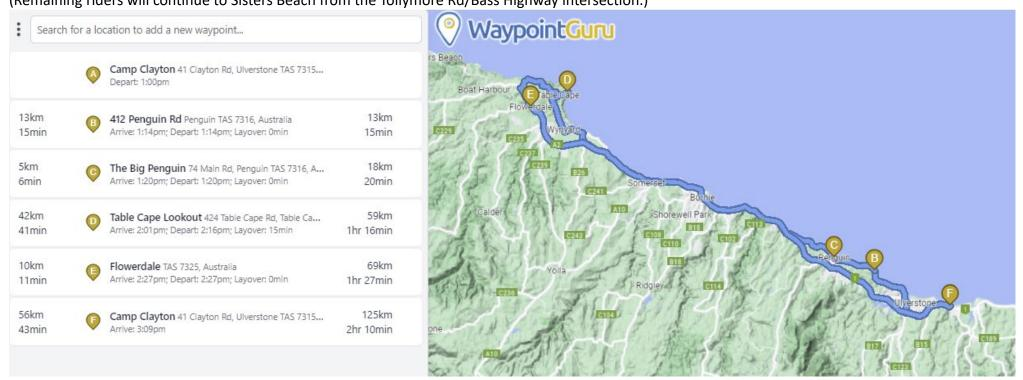
https://maps.app.goo.gl/GBjbmFDNwdAPzeYj8 (Google Maps for navigation)

https://waypoint.guru/e9f89586 (use on a PC only)

40 Min riding time. 46 km total

Option 2 (2 hrs 15 mins)

Depart Camp Clayton 1.00pm for Sulphur Creek Roundabout via Ulverstone and Penguin. Continue to Table Cape Lookout via Wynyard for a 15 min photo stop. Continue to the Bass Highway via Tollymore Road. Return to Camp Clayton via Bass Highway. Photo time 15 mins. (Remaining riders will continue to Sisters Beach from the Tollymore Rd/Bass Highway intersection.)



Maps / Duration / Distance

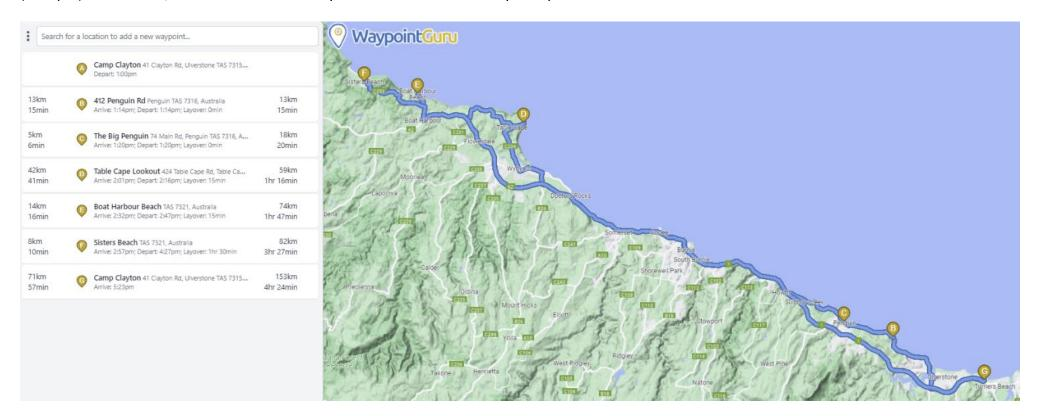
https://maps.app.goo.gl/EJuEmnV3sqg4DSD39 (Google Maps for navigation)

https://waypoint.guru/875a27db (use on a PC only)

1 hr 55 min riding time. 125 km total

Option 3 (3 hrs 30 mins - 4 hr 40 min)

Depart Camp Clayton 1.00 pm for Sulphur Creek Roundabout via Ulverstone and Penguin. Continue to Table Cape Lookout via Wynyard for a 15 min photo stop. Continue to Bass Highway via Tollymore Road. Continue to Boat Harbour Beach for a 15 min photo stop. Continue to Sisters Beach for afternoon tea (3.00 pm) and a beach/bush walk. Leave when you wish but at the latest by 4.30 pm



Maps / Durations / Distance

https://maps.app.goo.gl/CFPZX4BzbyeG4tmW7 (Google Maps for navigation)

https://waypoint.guru/db207bba (use on a PC only)

2 hr 24 min riding time. 153 km total

Ride Points

- 1. Sign on and briefing at dinner 6pm Saturday 19th October.
- 2. Please start by photographing the route from our Tasmania map so you know where we are going. Have Google Maps ready on your mobile phone or GPS if using technology.
- 3. Lead rider will wear a yellow vest and Tail End Charlie will wear an orange vest.
- 4. Ensure the visible ribbon is tied to the rear of your motorcycle.
- 5. Corner marking It is imperative that we DO NOT LEAVE our corner before Tail End Charlie arrives.
- 6. Ride Leader will sound the bike horn 3 times at 3 minutes before start. 2 times at 2 minutes and 1 time at 1 minute to go.
- 7. To keep the ride on schedule, please make every effort to be on time at departure points.
- 8. Fuel available in Ulverstone toward the end of the ride.
- 9. If you leave the ride, please advise the Ride Leader or Tail End Charlie.